

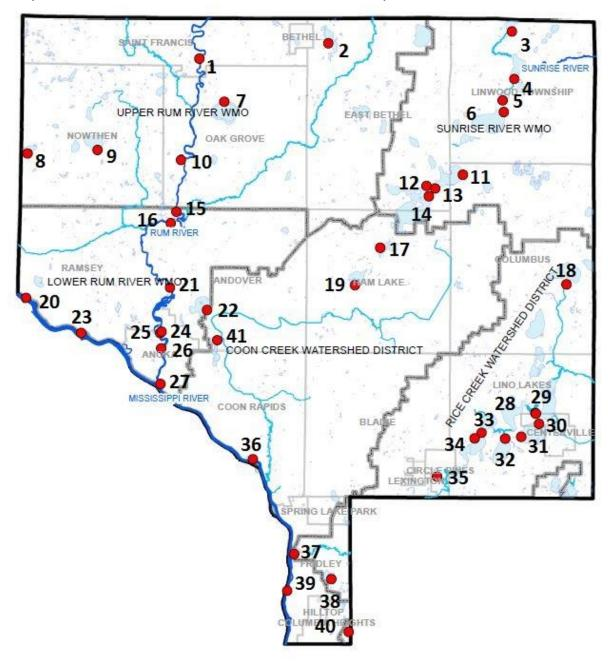
# Anoka County Boat Launch Inventory

#### Table of Contents

Map	p of boat launch locations in Anoka County	4
1.	Rum River North County Park	5
2.	Lake Minard	8
3.	Typo Lake	11
4.	Martin Lake	15
5.	Island Lake	19
6.	Linwood Lake	23
7.	Lake George	28
8.	East Twin Lake	34
9.	Lake Pickerel	37
10.	Rum River at Viking Boulevard	42
11.	Coon Lake - North	45
12.	Coon Lake - East	50
13.	Coon Lake - N Dogwood Rd/ Coon Lake - N Forest Rd	55
14.	Coon Lake Beach W Lincoln Dr	61
15.	Rum River Central Regional Park - North	64
16.	Rum Central Regional Park - South	68
17.	Lake Netta	73
18.	Howard Lake	76
19.	Ham Lake	82
20.	Mississippi River - Highway 10 Rest-stop	87
21.	Rum River - Strootman Park	91
22.	Round Lake	95
23.	Mississippi River - Mississippi West Regional Park	99
24.	Rum River - Anoka High School	105
25.	Rum River - Coolidge, Brom Canoe Rest Stop	109
26.	Rum River – Rum River South County Park	113
27.	Rum River - Akin Riverside Park	118
28.	Peltier Lake – Canoe Launch	123
29.	Peltier Lake - Trailer Launch	127

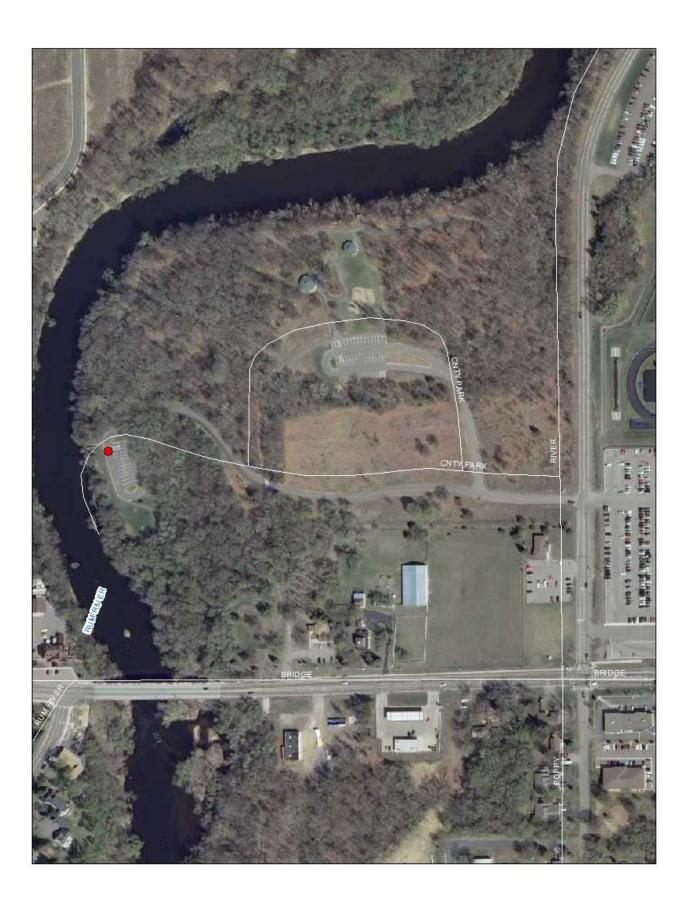
30.	Centerville - North	. 131
31.	Centerville - West	. 134
32.	Reshanau Lake - Private Residential	. 139
33.	Rice Lake - Rice Creek Entrance	. 142
34.	Rice Lake - Surfside Seaplane Base	. 144
35.	Golden Lake	. 147
36.	Mississippi River - Coon Rapids Dam Regional Park	. 151
37.	Locke Lake	. 155
38.	Moore Lake	. 158
39.	Mississippi River - Riverfront Regional Park	. 162
40.	Silver Lake	. 166
41.	Crooked Lake	. 171

#### Map of boat launch locations in Anoka County



## 1. Rum River North County Park

Task:	Answer	Yes?	No?	Maybe?	Description
Location (City	Saint Francis				
&Watershed org.)	Upper Rum				
	River WMO				
Owner/Operator	Anoka Co				
	Parks				
Parking for trailers?		Χ			3
Parking for cars?		Χ			17
Disabled parking?		Χ			1
Ramp	Wood steps				Carry in only
materials/condition	down onto				
	a cement				
	slab				
Dock(s)?			Х		
Toilets?		Χ			1
Trash?		Χ			
AIS signage			Χ		
Use level-low, med,	Med				
high					
Presence of lake			Χ		
association or Lid?					



# Parking Lot



Ramp



#### 2. Lake Minard

Task:	Answer	Yes?	No?	Maybe?	Description
Location (City	East Bethel				
&Watershed org.)	Upper Rum				
	River WMO				
Owner/Operator	Unknown				Not
					Managed
Parking for trailers?			Χ		
Parking for cars?			X		No formal
					parking
Disabled parking?			Χ		
Ramp	Earth ramp				Eroded, Poor
materials/condition	just off of				Condition
	road				
Dock(s)?			Χ		
Toilets?			Χ		
Trash?			X		
AIS signage			Χ		
Use level-low, med,	Low				
high					
Presence of lake			Χ		
association or Lid?					



## Ramp



# 3. Typo Lake

Task:	Answer	Yes?	No?	Maybe?	Description
Location (City	Linwood				
&Watershed org.)	Sunrise				
	River WMO				
Owner/Operator	DNR T&W				
Parking for trailers?		Χ			10
					Not lined
Parking for cars?		Χ			Lot not lined,
					can park
					anywhere
Disabled parking?			Χ		
Ramp	Concrete				Good
materials/condition	Plank				Condition
Dock(s)?		Х			
Toilets?			Χ		
Trash?			X		
AIS signage		Χ			
Use level-low, med,	Low				
high					
Presence of lake			Χ		
association or Lid?					



#### Ramp



AIS Signs



AIS Sign

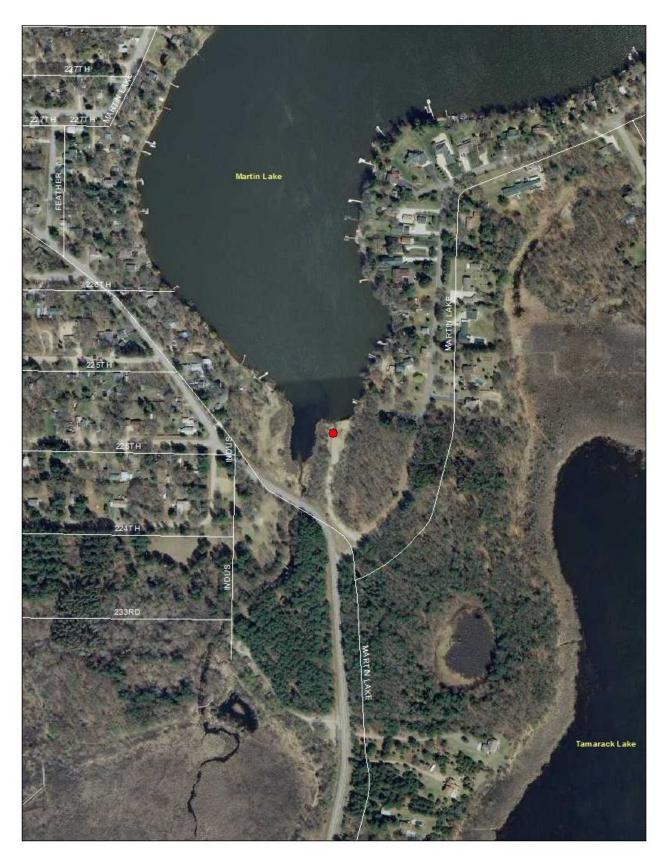


Unofficial Parking Lot



#### 4. Martin Lake

Task:	Answer	Yes?	No?	Maybe?	Description
Location (City	Linwood				
&Watershed org.)	Sunrise				
	River WD				
Owner/Operator	Anoka Co				
	Park				
Parking for trailers?		Χ			10
Parking for cars?		Χ			3
Disabled parking?		Χ			2
Ramp	Concrete				Single Lane
materials/condition	Slab				Good
					Condition
Dock(s)?		Χ			1
Toilets?		Χ			1
Trash?		Χ			
AIS signage		Χ			
Use level-low, med,	Med				
high					
Presence of lake		Χ			
association or Lid?					



# Bathroom/Trash



AIS Signs



## Ramp




Parking Lot



## 5. Island Lake

Task:	Answer	Yes?	No?	Maybe?	Description
Location (City	Linwood				
&Watershed org.)	Sunrise				
	River WMO				
Owner/Operator	DNR T&W				
Parking for trailers?		Χ			No formal
					spots but
					enough
					room
Parking for cars?		Χ			No formal
					spots but
					enough
					room
Disabled parking?			Χ		
Ramp	Earth/Gravel				Very eroded,
materials/condition					Poor
					Condition
Dock(s)?			Χ		
Toilets?			Х		
Trash?			Х		
AIS signage			X		
Use level-low, med,	Low				
high					
Presence of lake			Χ		
association or Lid?					



Ramp



Ramp




## **Unofficial Lot**



#### 6. Linwood Lake

Task:	Answer	Yes?	No?	Maybe?	Description
Location (City	Linwood				
&Watershed org.)	Sunrise				
	River WMO				
Owner/Operator	Anoka Co				
	Parks				
Parking for trailers?		Χ			29
Parking for cars?		Χ			8
Disabled parking?		Х			3
Ramp	Concrete				2 lanes,
materials/condition	Plank				Good
					condition
Dock(s)?		Χ			1
Toilets?		Χ			1
Trash?		Χ			1
AIS signage		Χ			
Use level-low, med,	High				
high					
Presence of lake		Χ			
association or Lid?					



Parking Lot



Ramp



# AIS Sign



AIS Signs




## Bathroom/Trash



## 7. Lake George

Task:	Answer	Yes?	No?	Maybe?	Description
Location (City	Oak Grove				
&Watershed org.)	Upper Rum				
	River WMO				
Owner/Operator	Anoka Co				
	Parks				
Parking for trailers?		Χ			28
Parking for cars?		Χ			11
Disabled parking?		Χ			4
Ramp	Concrete				2 Lanes
materials/condition	Slab				Good
					Condition
Dock(s)?		Χ			1
Toilets?		Χ			1
Trash?		Χ			
AIS signage		Χ			
Use level-low, med,	High				
high					
Presence of lake		Χ			LID
association or Lid?					



#### Bathroom



AIS Sign



Trash



AIS Signs



## Ramp



AIS Sign




# Parking Lot



#### 8. East Twin Lake

Task:	Answer	Yes?	No?	Maybe?	Description
Location (City	Nowthen				
&Watershed org.)	Upper Rum				
	River WMO				
Owner/Operator	City of				
	Nowthen				
Parking for trailers?		Х			15
Parking for cars?			Х		Public uses
					trailer spots
					for cars
Disabled parking?			Χ		
Ramp	Concrete				Single Lane
materials/condition	Plank				Good
					Condition
Dock(s)?		Χ			1
Toilets?			Χ		There are
					restrooms at
					beach in
					park
Trash?		Χ			
AIS signage			Х		
Use level-low, med,	Med				
high					
Presence of lake			Х		
association or Lid?					



# Parking

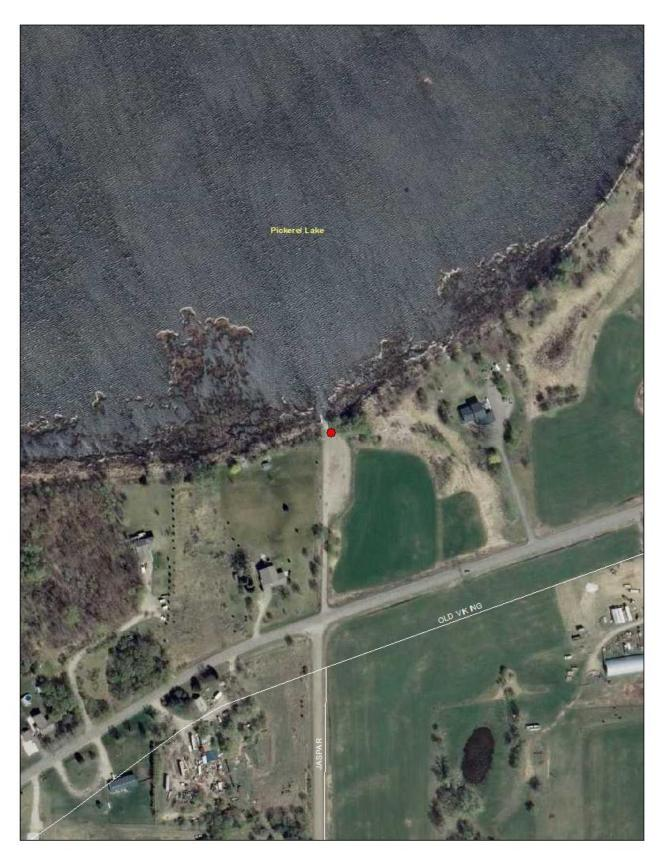


Launch



#### 9. Lake Pickerel

Task:	Answer	Yes?	No?	Maybe?	Description
Location (City	Nowthen				
&Watershed org.)	URRWMO				
Owner/Operator	DNR T&W				
Parking for trailers?		X			Dirt/gravel No lines
Parking for cars?		Χ			No Lines
Disabled parking?			Χ		
Ramp	Concrete				Moderate
materials/condition	Plank				condition
Dock(s)?		Χ			
Toilets?			Х		
Trash?			Х		
AIS signage		Χ			
Use level-low, med,	Low				Primarily
high					used for
					hunting
Presence of lake			Х		
association or Lid?					



## Parking



AIS sign



#### Dock for winter



Launch




## Signage



## 10. Rum River at Viking Boulevard

Task:	Answer	Yes?	No?	Maybe?	Description
Location (City	Oak Grove				
&Watershed org.)	Upper Rum				
	River WMO				
Owner/Operator	None				Public
					utilizes this
					intersection
Parking for trailers?			Х		Unofficial
					Parking on
					street
Parking for cars?			Х		Unofficial
					Parking on
					street
Disabled parking?			X		
Ramp	Earth				Carry in only
materials/condition					
Dock(s)?			Χ		
Toilets?			Χ		
Trash?			X		
AIS signage			X		
Use level-low, med,	Med				
high					
Presence of lake			Χ		
association or Lid?					



Trail to River




Road/street parking



#### 11. Coon Lake - North

Task:	Answer	Yes?	No?	Maybe?	Description
Location (City	East Bethel				
&Watershed org.)	Sunrise				
	River WMO				
Owner/Operator	MN DNR				
Parking for trailers?		Χ			25
Parking for cars?			Χ		
Disabled parking?		Χ			2
Ramp	Concrete				2 Lanes
materials/condition	Plank				Good
					condition
Dock(s)?		Χ			1
Toilets?		Χ			2
Trash?		Χ			
AIS signage		Χ			
Use level-low, med,	High				
high					
Presence of lake		Χ			LID
association or Lid?					



## Bathrooms/Trash



AIS Signs



## AIS Sign



Parking Lot



AIS Sign




Ramp



#### 12. Coon Lake - East

Task:	Answer	Yes?	No?	Maybe?	Description
Location (City	Columbus				
&Watershed org.)	Sunrise				
	River WMO				
Owner/Operator	Anoka Co				
	Parks				
Parking for trailers?		Χ			44
Parking for cars?		Χ			0
Disabled parking?		Χ			1
Ramp	Concrete				2 Lanes
materials/condition	Plank				Good
					Condition
Dock(s)?		Χ			1
Toilets?		Χ			1
Trash?		Χ			
AIS signage		Χ			
Use level-low, med,	High				
high					
Presence of lake		Χ			LID
association or LID?					



Trash/Recycling



Restrooms



## AIS Signs



AIS Sign



## Ramp




Ramp



## 13. Coon Lake - N Dogwood Rd/ Coon Lake - N Forest Rd

Task:	Answer	Yes?	No?	Maybe?	Description
Location (City	East Bethel				
&Watershed org.)	Sunrise				
	River WMO				
Owner/Operator	Coon Lake				
	Beach				
	Community				
Parking for trailers?			Χ		
Parking for cars?					
			Х		
Disabled parking?			X		
Ramp	Concrete				Single Lane
materials/condition	Plank				Very good
					condition,
					re-done in
					2014
Dock(s)?			X		
Toilets?			Х		
Trash?			X		
AIS signage		X			
Use level-low, med,	Med				
high					
Presence of lake		X			LID
association or Lid?					



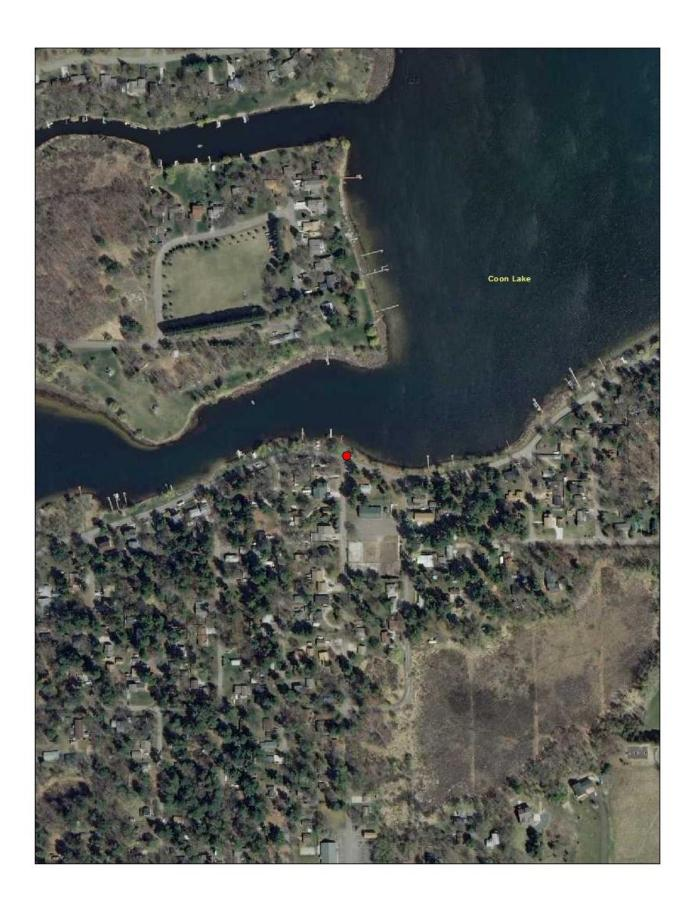
Launch & AIS sign



No parking on lake side



Task:	Answer	Yes?	No?	Maybe?	Description
Location (City	East Bethel				
&Watershed org.)	Sunrise				
	River WMO				
Owner/Operator	Coon Lake				
	Beach				
	Community				
Parking for trailers?			Х		
Parking for cars?					
			Χ		
Disabled parking?			Х		
Ramp	Dirt lane off				Very eroded,
materials/condition	of road				Poor
					condition
Dock(s)?			Χ		
Toilets?			Χ		
Trash?			X		
AIS signage		Χ			
Use level-low, med,	Low				
high					
Presence of lake		X			LID
association or Lid?					



AIS Sign




Ramp



#### 14. Coon Lake Beach W Lincoln Dr.

Task:	Answer	Yes?	No?	Maybe?	Description
Location (City	East Bethel				
&Watershed org.)	Sunrise				
	River WMO				
Owner/Operator	Coon Lake				
	Beach				
	Community				
Parking for trailers?			Χ		
Parking for cars?					
			X		
Disabled parking?			Χ		
Ramp	Dirt lane off				Eroded, Poor
materials/condition	of road				condition
Dock(s)?			Χ		
Toilets?			X		
Trash?			X		
AIS signage		Χ			
Use level-low, med,	Low				
high					
Presence of lake		X			LID
association or Lid?					



AIS Sign




Ramp



# 15. Rum River Central Regional Park - North

Task:	Answer	Yes?	No?	Maybe?	Description
Location (City	Ramsey				
&Watershed org.)	Lower Rum				
	River WMO				
Owner/Operator	Anoka Co				
	Parks				
Parking for trailers?		Χ			10
Parking for cars?		Χ			22
Disabled parking?		Х			2
Ramp	Plank				Moderate
materials/condition					Condition
Dock(s)?			Х		
Toilets?		Χ			2
Trash?			Х		
AIS signage			Χ		
Use level-low, med,	Med				
high					
Presence of lake			Х		
association or Lid?					



## Launch



Parking




Signage



# 16. Rum Central Regional Park - South

Task:	Answer	Yes?	No?	Maybe?	Description
Location (City	Ramsey				
&Watershed org.)	Lower Rum				
	River MWO				
Owner/Operator	Anoka Co				
	Parks				
Parking for trailers?		Χ			8
Parking for cars?		Χ			17
Disabled parking?		Χ			3
Ramp	Earth				Carry in only
materials/condition					
Dock(s)?			Х		
Toilets?			Χ		Toilets and
					trash in
					other areas
					of park
Trash?			X		
AIS signage		Χ			
Use level-low, med,	Med				
high					
Presence of lake			Χ		
association or Lid?					



## Parking



AIS signage



Trail to river



Trail entrance from parking



## Parking from other side



### 17. Lake Netta

Task:	Answer	Yes?	No?	Maybe?	Description
Location (City	Ham Lake				
&Watershed org.)	Coon Creek				
	WD				
Owner/Operator	City of Ham Lake				
Parking for trailers?		Χ			No formal
					spots, but
					space
					available
Parking for cars?					No formal
		Χ			spots, but
					space
					available
Disabled parking?			Х		
Ramp	Earth Ramp				Very eroded,
materials/condition					Poor
					condition
Dock(s)?			Х		
Toilets?			Х		
Trash?		Χ			
AIS signage			Χ		
Use level-low, med,	Low				
high					
Presence of lake			Χ		
association or Lid?					



# Ramp




Unofficial Parking Lot



### 18. Howard Lake

Task:	Answer	Yes?	No?	Maybe?	Description
Location (City	Columbus				
&Watershed org.)	Rice Creek WD				
Owner/Operator	DNR T&W				
Parking for trailers?			Х		A trailer could fit but no designated spots
Parking for cars?		Х			No designated spots
Disabled parking?		Χ			2
Ramp materials/condition	dirt/grass launch				Carry in only
Dock(s)?		X			Badly damaged
Toilets?			Χ		
Trash?			Χ		
AIS signage			Χ		
Use level-low, med, high	Low				For hunting
Presence of lake association or Lid?			X		



Entrance from road + park signs



More park signs



Parking area




Disabled parking signs



## Canoe entrance + signs



Canoe launch




## Close-up of park sign



### 19. Ham Lake

Task:	Answer	Yes?	No?	Maybe?	Description
Location (City	Ham Lake				
&Watershed org.)	Coon Creek				
	WD				
Owner/Operator	City of Ham				
	Lake				
Parking for trailers?		Х			14
Parking for cars?					13
		Χ			
Disabled parking?			X		
Ramp	Concrete				Single Lane
materials/condition	Plank				Good
					condition
Dock(s)?		Χ			1
Toilets?		Χ			1
Trash?		Χ			
AIS signage		Χ			
Use level-low, med,	Med				
high					
Presence of lake		Χ			Lake
association or Lid?					Association



AIS Sign



Bathroom/Trash



## Ramp



AIS Sign



# AIS Sign




Parking Lot



# 20. Mississippi River - Highway 10 Rest-stop


Task:	Answer	Yes?	No?	Maybe?	Description
Location (City	Ramsey				
&Watershed org.)	Lower Rum				
	River WMO				
Owner/Operator	DNR T&W				
	Region				
	Office 6B				
Parking for trailers?			Χ		
Parking for cars?		Χ			30
Disabled parking?			Х		
Ramp	Earth				Carry in Only
materials/condition					
Dock(s)?			X		
Toilets?		Χ			
Trash?		Χ			
AIS signage		Χ			
Use level-low, med,	Low				
high					
Presence of lake			Х		
association or LID?					



### Entrance



Path to river



# Parking




AIS signs



### 21. Rum River - Strootman Park

Task:	Answer	Yes?	No?	Maybe?	Description
Location (City	Andover				
&Watershed org.)	Lower Rum				
	River WMO				
Owner/Operator	DNR T&W				
	Region				
De director de la collección	Office 6B	V			Nie Cerrel
Parking for trailers?		Х			No formal
					parking. no lined out
					spots
Parking for cars?		Χ			No formal
					parking. no
					lined out
					spots
Disabled parking?			X		
Ramp	Wooden				Moderate
materials/condition	launch pad				Condition
Dock(s)?			Χ		
Toilets?			Х		
Trash?		Χ			
AIS signage			Х		
Use level-low, med,	Low				
high					
Presence of lake			Χ		
association or Lid?					



## Wooden launch pad



Trail entrance




### Trail entrance



### 22. Round Lake

Task:	Answer	Yes?	No?	Maybe?	Description
Location (City	Andover				
&Watershed org.)	Lower Rum				
	River WMO				
Owner/Operator	Anoka Co				
	Parks				
Parking for trailers?		Х			No formal or
					lined spots
Parking for cars?		Х			No formal or
					lined spots
Disabled parking?			X		
Ramp	Earth				Very poor
materials/condition					condition,
					heavily
					rutted
Dock(s)?			X		
Toilets?			X		
Trash?			X		
AIS signage			X		
Use level-low, med,	Low				For canoes
high					or small
					boats
Presence of lake			Χ		
association or Lid?					




### Road Entrance



Ramp




# Frontage Road/Parking & No Hunting Sign



# 23. Mississippi River - Mississippi West Regional Park

Task:	Answer	Yes?	No?	Maybe?	Description
Location (City	Ramsey				
&Watershed org.)	Lower Rum				
	River WMO				
Owner/Operator	Anoka Co				
	Parks				
Parking for trailers?		X			8
Parking for cars?		Χ			6
Disabled parking?		Χ			1
Ramp	Concrete				Single Lane
materials/condition	Slab				Great
					Condition
					Recently
					Renovated
Dock(s)?			X		
Toilets?		Χ			
Trash?		Χ			
AIS signage		Χ			
Use level-low, med,	Med				Likely only
high					used by
					lakeshore
					homeowners
					and guests
Presence of lake			Χ		
association or Lid?					



# Parking



AIS sign



## Ramp



Disabled parking



## Signage




**Toilet and Trash** 



## Ramp zoomed out



Blocked off road to old launch



# 24. Rum River - Anoka High School

Task:	Answer	Yes?	No?	Maybe?	Description
Location (City	Anoka				
&Watershed org.)	Lower Rum				
	River WMO				
Owner/Operator	Anoka High School				
Parking for trailers?			Х		Some parking over by high school
Parking for cars?			Х		Some parking over by high school
Disabled parking?			Χ		
Ramp	Earth &				Carry in only
materials/condition	wooden				Moderate
	steps down				Condition
	to river				
Dock(s)?			Χ		
Toilets?			Х		
Trash?			Χ		
AIS signage			Χ		
Use level-low, med,	Med				
high					
Presence of lake			X		
association or Lid?					



Steps down to river



Paved trail next to steps




Steps again



# 25. Rum River - Coolidge, Brom Canoe Rest Stop

Task:	Answer	Yes?	No?	Maybe?	Description
Location (City	Anoka				
&Watershed org.)	Lower Rum				
	River WMO				
Owner/Operator	City of Anoka				
Parking for trailers?			X		Informal
					street and
					dead end
					parking
Parking for cars?			Χ		Informal
					street and
					dead end
Disabled services2			V		parking
Disabled parking?	Carall		Х		C
Ramp	Small				Carry in only
materials/condition	wooden pier built-				Moderate Condition
					Condition
	in/natural				
Dock(s)?	ramp		Х		
Toilets?			X		
Trash?			X		
AIS signage			X		
Use level-low, med,	Low		Λ		
high	LOW				
Presence of lake			Х		
association or Lid?					



# Dead End/Parking



Park area



Steps to Carry-In Site




Park/Canoe Carry-in Site



# 26. Rum River – Rum River South County Park

Task:	Answer	Yes?	No?	Maybe?	Description
Location (City	Anoka				
&Watershed org.)	Lower Rum				
	River WMO				
Owner/Operator	Anoka Co				
	Parks				
Parking for trailers?		Χ			9
Parking for cars?		Χ			48
Disabled parking?		Χ			1
Ramp	Concrete				2 Lanes
materials/condition	Plank				Good
					Condition
Dock(s)?			Χ		
Toilets?		Χ			1
Trash?		Χ			
AIS signage		Χ			
Use level-low, med,	High				
high					
Presence of lake			Χ		
association or Lid?					



# Parking



Car Parking in Other Lot



Signage



Ramp



## Ramp Entrance

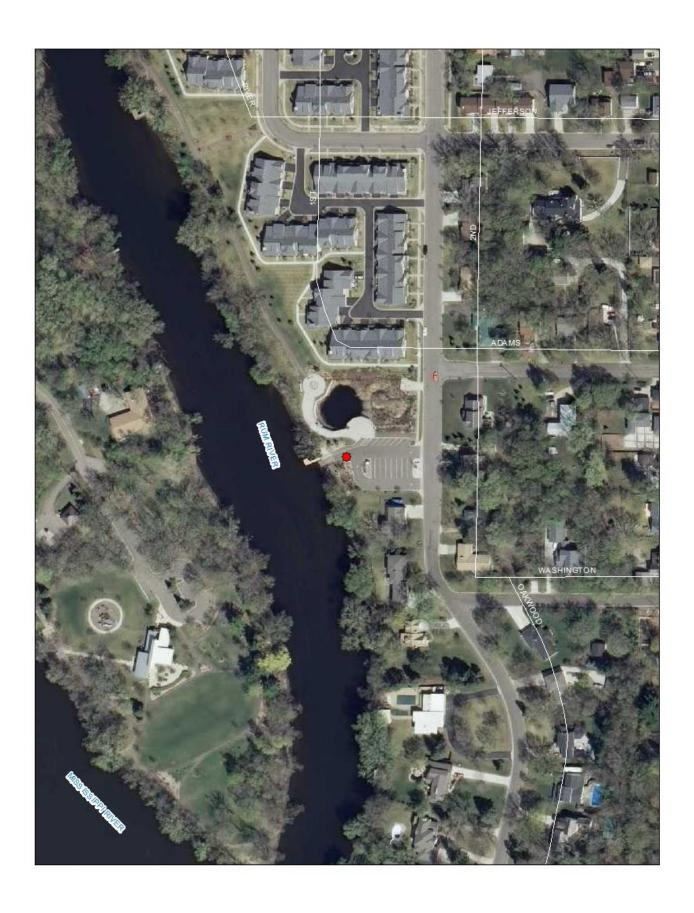


Toilets & Trash



### 27. Rum River - Akin Riverside Park

Task:	Answer	Yes?	No?	Maybe?	Description
Location (City	Anoka				
&Watershed org.)	Lower Rum				
	River WMO				
Owner/Operator	City of Anoka				
Parking for trailers?		Χ			8
Parking for cars?		Χ			7
Disabled parking?			Χ		
Ramp	Concrete Plank				Single Lane
materials/condition					Good
					Condition
Dock(s)?		Χ			1 dock
					Slips also
					located here
Toilets?		Χ			1
Trash?		Χ			
AIS signage			Х		
Use level-low, med,	High				
high					
Presence of lake			Χ		
association or Lid?					



# Parking and Dock Storage



Trailer Parking only sign



Signage



Ramp



Signage




Signage



### 28. Peltier Lake – Canoe Launch

Task:	Answer	Yes?	No?	Maybe?	Description
Location (City	Lino Lakes				
&Watershed org.)	Rice Creek				
	WD				
Owner/Operator	Anoka Co Parks				
Parking for trailers?		X			Shares
					parking lot
					with Trailer
					Launch
Parking for cars?		Χ			5
Disabled parking?		X			1
Ramp	Earth				Carry in Only
materials/condition					
Dock(s)?			Χ		Not at this
					launch
Toilets?		Χ			
Trash?		Χ			
AIS signage		Х			Not at creek access, but at other access
Use level-low, med,	Med				
high					
Presence of lake				Χ	
association or Lid?					



### AIS and other signage



#### Creek canoe access




# Whole Park



### 29. Peltier Lake - Trailer Launch

Task:	Answer	Yes?	No?	Maybe?	Description
Location (City	Lino Lakes				
&Watershed org.)	Rice Creek				
	WD				
Owner/Operator	Anoka Co				
	Parks				
Parking for trailers?		Χ			20
Parking for cars?		Χ			
Disabled parking?		Χ			1
Ramp	Concrete				Single Lane
materials/condition	Plank				Good
					Condition
Dock(s)?		Χ			1
Toilets?		Χ			1
Trash?		Χ			
AIS signage		Χ			
Use level-low, med,	High				
high					
Presence of lake				Χ	
association or Lid?					



### **Parking**



AIS and other signage



### More signage



Whole Park



### 30. Centerville - North

Task:	Answer	Yes?	No?	Maybe?	Description
Location (City	Centerville				Waterworks
&Watershed org.)	Rice Creek				Beach Club.
	WD				Launch still
					open and
					accessible
					for a fee
Owner/Operator	Waterworks				
	Beach Club				
Parking for trailers?				Χ	Can park in
					open space,
					Not lined out
Parking for cars?		Χ			
Disabled parking?			Χ		
Ramp	Gravel/dirt				Snow cover
materials/condition					
Dock(s)?			X		
Toilets?			X		
Trash?			X		
AIS signage			Χ		
Use level-low, med,	Low				
high					
Presence of lake			Χ		
association or Lid?					




# Parking and Launch



### 31. Centerville - West

Task:	Answer	Yes?	No?	Maybe?	Description
Location (City	Lino Lakes				
&Watershed org.)	Rice Creek				
	WD				
Owner/Operator	Anoka Co				
	Parks				
Parking for trailers?		Χ			28
Parking for cars?		Χ			8
Disabled parking?		Χ			2
Ramp	Concrete				2 Lanes
materials/condition	Plank				Good
					Condition
Dock(s)?		Χ			2
Toilets?		Χ			1
Trash?		Χ			
AIS signage		Χ			
Use level-low, med,	High				
high					
Presence of lake		Χ			
association or Lid?					




### Entrance



Parking Lot



AIS signs



Launch close-up




Exit AIS sign



### 32. Reshanau Lake - Private Residential

Task:	Answer	Yes?	No?	Maybe?	Description
Location (City	Lino Lakes				
&Watershed org.)	Rice Creek				
	WD				
Owner/Operator	Unknown				Believe
					private
					launch for
					lakeshore
					homeowners
					only
Parking for trailers?			Х		
Parking for cars?			X		
Disabled parking?			X		
Ramp	Concrete				Single Lane
materials/condition	Slab				Moderate
					Condition
Dock(s)?		Χ			1
Toilets?			Χ		
Trash?			X		
AIS signage			Χ		
Use level-low, med,	low				Just for
high					nearby
					residents
Presence of lake			X		
association or Lid?					



# Launch/possible parking



Neighboring park



### 33. Rice Lake - Rice Creek Entrance

Task:	Answer	Yes?	No?	Maybe?	Description
Location (City	Lino Lakes				
&Watershed org.)	Rice Creek WD				
Owner/Operator	DNR T&W				
	Region Office				
	6B				
Parking for trailers?			Χ		
Parking for cars?		Χ			Parking
					short ways
					down road
Disabled parking?			Χ		
Ramp	Earth/Wooden				Carry In only
materials/condition	steps				
Dock(s)?			Χ		
Toilets?			Χ		
Trash?			Χ		
AIS signage			Χ		
Use level-low, med,	Med				Carry in only
high					
Presence of lake			Χ		
association or Lid?					

# Creek entrance from opposite side




Creek Signage



# 34. Rice Lake - Surfside Seaplane Base

Task:	Answer	Yes?	No?	Maybe?	Notes
Location (City	Lino Lakes				
&Watershed org.)	Rice Creek				
	WD				
Owner/Operator	Surfside				
	Seaplane				
	Base				
Parking for trailers?			X		
Parking for cars?			Χ		Parking
					available
					down
					shoreline
Disabled parking?			Х		
Ramp	Earth				Single Lane
materials/condition					Moderate
					Condition
Dock(s)?		Х			2
Toilets?		Х			
Trash?			Х		
AIS signage		Χ			
Use level-low, med,	Med				
high					
Presence of lake				Χ	
association or Lid?					



### Launch




AIS Signage



### 35. Golden Lake

Task:	Answer	Yes?	No?	Maybe?	Description
Location (City	Circle Pines				
&Watershed org.)	Rice Creek				
	WD				
Owner/Operator	City of Circle				
Doubing for trailors?	Pines		X		Facual
Parking for trailers?			Х		Enough
					room for
					trailers but
					no
					designated
					spots
Parking for cars?		Χ			78
Disabled parking?		Χ			3
Ramp	Concrete				Single Lane
materials/condition	Plank				Moderate
					Condition
Dock(s)?			Χ		
Toilets?		Χ			
Trash?		Χ			
AIS signage		Χ			
Use level-low, med,	Low				
high					
Presence of lake				Χ	
association or Lid?					



#### **AIS SIGNAGE**



**Boat Launch** 

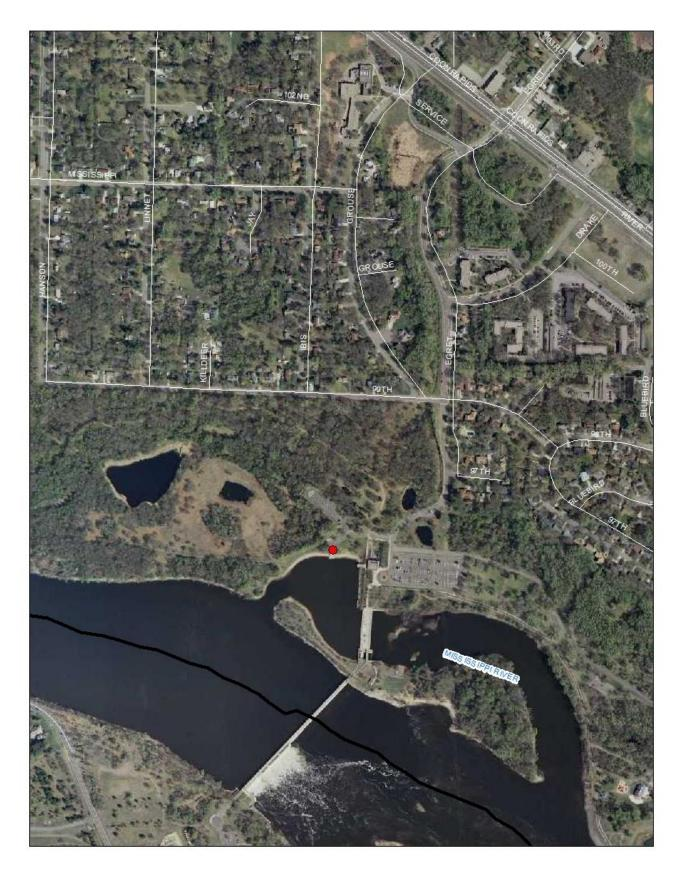


### Whole Park



## 36. Mississippi River - Coon Rapids Dam Regional Park

Task:	Answer	Yes?	No?	Maybe?	Description
Location (City	Coon Rapids				
&Watershed org.)	Coon Creek				
	WD				
Owner/Operator	Anoka Co Parks				
Parking for trailers?		Χ			22
Parking for cars?			Х		Parking
					nearby at
					visitor center
Disabled parking?		Χ			1
Ramp	Concrete				2 Lanes
materials/condition	Plank				Good
					Condition
Dock(s)?		Χ			
Toilets?			X		Not at
					launch
					available at
					visitor center
					and along
T ! . ?		V			park paths
Trash?		Х			Including a
					dumpster near launch
AIC signage		V			near launth
AIS signage	Hiah	Х			
Use level-low, med, high	High				
Presence of lake			X		
association or Lid?					



## Ramp and AIS Signage



Parking Lot Trailer Sign



Parking Lot



### 37. Locke Lake

Task:	Answer	Yes?	No?	Maybe?	Description
Location (City	Fridley				In Manomin
&Watershed org.)	Rice Creek				County Park
	WD				
Owner/Operator	Anoka Co				
	Parks				
Parking for trailers?			Χ		
Parking for cars?			Χ		
Disabled parking?			Х		
Ramp	Paved				
materials/condition	sidewalk				
Dock(s)?			Χ		Fishing Pier
					Present
Toilets?			Χ		
Trash?		Х			
AIS signage			Χ		
Use level-low, med,	low				No car
high					access, could
					launch canoe
Presence of lake			Χ		
association or LID?					



Park & Possible Canoe Launch




Park Sidewalk Entrance



### 38. Moore Lake


Task:	Answer	Yes?	No?	Maybe?	Description
Location (City	Fridley				
&Watershed org.)	Rice Creek				
	WD				
Owner/Operator	City of				
	Fridley				
Parking for trailers?		Χ			Yes, but
					carry in only
Parking for cars?		Χ			100
Disabled parking?		Χ			6
Ramp	No Ramp,				
materials/condition	Carry In				
	Only				
Dock(s)?			X		Fishing Pier
					to North
Toilets?		Χ			
Trash?		Χ			
AIS signage			Χ		None visible
					from beach
Use level-low, med,	High use for				
high	swimming,				
	Low for				
	canoeing				
Presence of lake			Х		
association or Lid?					



NE side of park



Center of Park



SW side of park



Center of Park



# 39. Mississippi River - Riverfront Regional Park

Task:	Answer	Yes?	No?	Maybe?	Description
Location (City	Fridley				
&Watershed org.)	Mississippi				
	River WMO				
Owner/Operator	Anoka Co				
	Parks				
Parking for trailers?		X			
Parking for cars?		Χ			
Disabled parking?		Х			
Ramp	Wood Plank				Single Lane
materials/condition					Moderate
					Condition
Dock(s)?			Χ		
Toilets?				Χ	Not in winter
Trash?		Х			
AIS signage		Χ			
Use level-low, med,	Med				
high					
Presence of lake			Х		
association or LID?					



Parking & Sidewalk Entrance



Disabled Parking

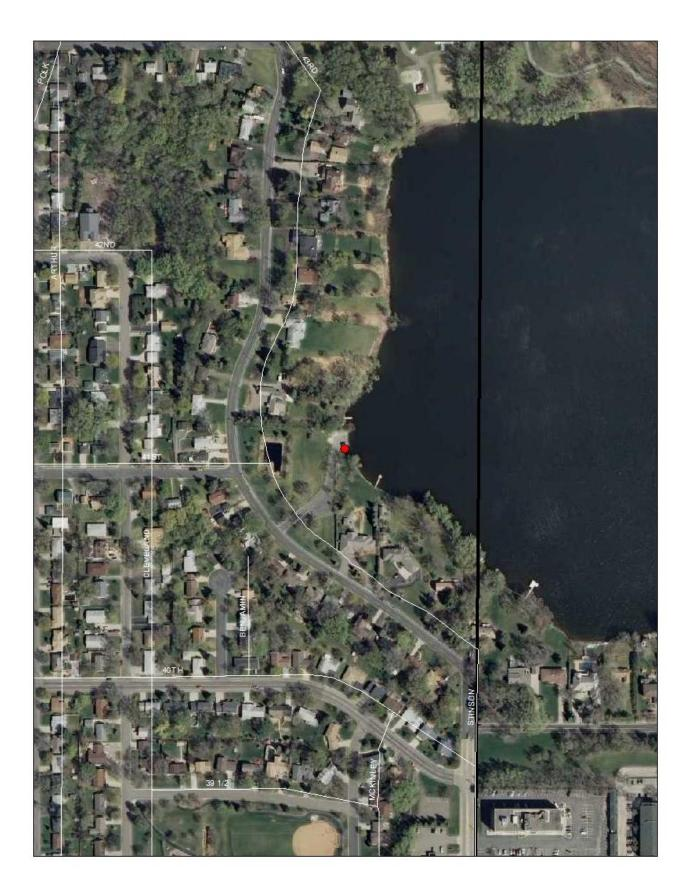


## AIS Signage & Ramp



### 40. Silver Lake


Task:	Answer	Yes?	No?	Maybe?	Description
Location (City	Columbia				
&Watershed org.)	Heights				
	Rice Creek				
	WD				
Owner/Operator	City of				
	Columbia				
	Heights				
Parking for trailers?			X		
Parking for cars?		Χ	Χ		5
Disabled parking?			Χ		
Ramp	Asphalt				Moderate
materials/condition	ramp				Conditions
Dock(s)?			Χ		
Toilets?			Χ		
Trash?		Χ			
AIS signage		Χ			
Use level-low, med,	Med				
high					
Presence of lake			Χ		
association or Lid?					



Boat Launch Ramp




Road down to ramp



Entrance Sign



Entrance & No Parking sign



## Other no parking sign

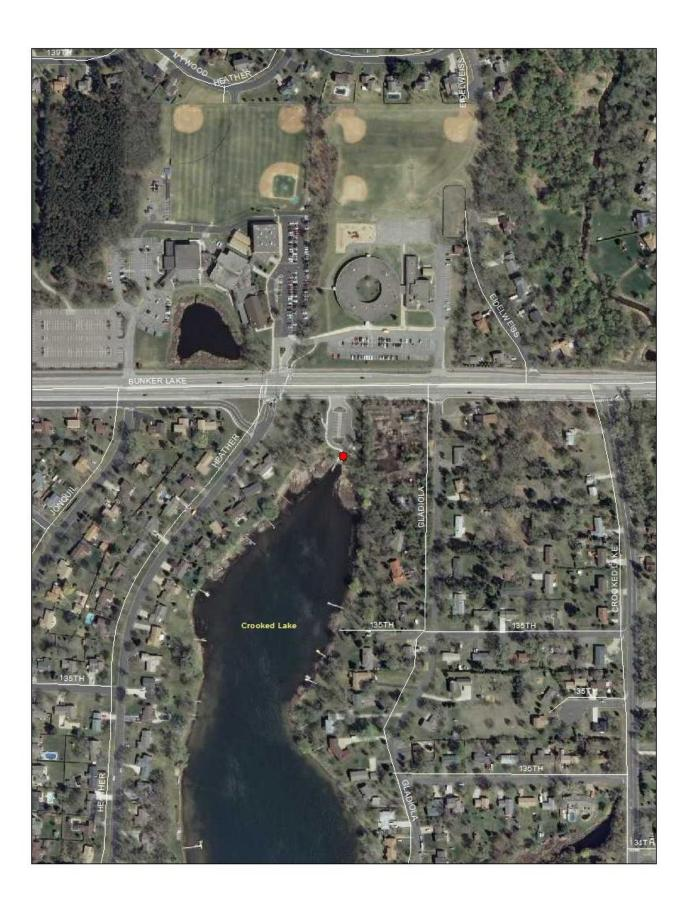


AIS and garbage



### 41. Crooked Lake

Task:	Answer	Yes?	No?	Maybe?	Description
Location (City	Andover				
&Watershed org.)	Coon Creek				
	WD				
Owner/Operator	City of				
	Andover				
Parking for trailers?		Х			8
Parking for cars?		Χ			Trailer
					parking
					doubles as 2
					stnd spots
Disabled parking?		X			2
Ramp	Concrete				Single Lane
materials/condition	Plank				Good
					Condition
Dock(s)?		X			1
Toilets?		X			1
					Not in winter
Trash?		X			
AIS signage		Χ			
Use level-low, med,	High				
high					
Presence of Lake		Χ			LID
Association or LID?					



## Neighboring Picnic Area



Ramp & AIS Signage



## More AIS & LID Signage



## Parking

